TRAVEL EXPENSE VOUCHER DAYTON INDEPENDENT SCHOOLS

NAME	Jay Brewer	
POSITION	Superintendent	
SUBMITTED FOR:	Jul-15	
DATE	July-15	

DAYTON INDEPENDENT SCHOOLS TRAVEL REIMBURSEMENT FORM

DATE	PURPOSE OF TRIP	FROM	то	# MILES	X	/PER MILE	MEALS	LOI	OGING	N	IISC.*	TOTAL
7/ 15-7/19	KASA	Dayton	Louisville	204	\$	6 0.43	\$ -	\$	-	\$	-	\$ 87.72
7/20/2015	Toyota	Dayton	Erlanger	28	\$	6 0.43	\$ -	\$	-	\$	-	\$ 12.04
7/21/2015	Advance Ed Training	Dayton	Lexington	186	\$	6 0.43	\$ -	\$	-	\$	-	\$ 79.98
							\$ -	\$	-	\$	-	
							\$ -	\$	-	\$	-	
							\$ -	\$	-	\$	-	
TOTALS							\$ -	\$	-	\$	-	\$ 179.74

* CHECK MILEAGE RATE WITH CENTRAL OFFICE. RATES SUBJECT TO CHANGE QUARTERLY BASED ON STATE MILEAGE RATE

A DETAILED RECEIPT MUST BE SUBMITTED FOR ALL CHARGES TO INCLUDE: LODGING, MEAL CHARGES, TOLLS, ETC. ALL MISCELLANOUS CHARGES MUST BE EXPLAINED ON THE REVERSE SIDE OF THIS FORM.

I certify that the amount requested is a correct statement of the amount due as itemized above.

Signature

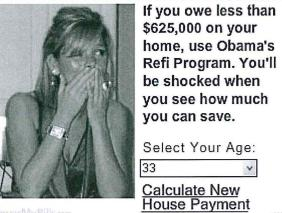


Trip to:

37 Atlantic Ave Erlanger, KY 41018-3151 14.16 miles / 21 minutes

Notes

Obama Gives Homeowners A Once In A Lifetime Mortgage Bailout

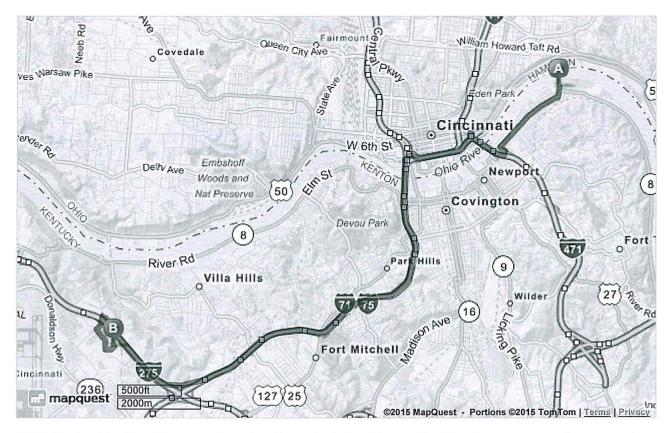


	A	200 Clay St, Dayton, KY 41074-1257	Download Free App
۲		1. Start out going south on Clay St toward 3rd Ave. Map	0.2 Mi 0.2 Mi Total
r)	8	2. Turn right onto 6th Ave / KY-8. Continue to follow KY-8. <u>Map</u> KY-8 is just past 5th Ave Angels In Training Child Care is on the corner If you reach 7th Ave you've gone a little too far	1.4 Mi 1.6 Mi Total
1	471	3. Merge onto I-471 N via the ramp on the left toward Cincinnati (Crossing into Ohio). <u>Map</u> If you reach Linden Ave you've gone about 0.1 miles too far	0.7 Mi 2.4 Mi Total
		9 4. Merge onto US-50 W / Fort Washington Way W via EXIT 6A toward I-71 S / I-75 / Third St. Map	1.4 Mi 3.8 Mi Total
21	50UTH	5. Merge onto I-71 S toward Louisville / Lexington (Crossing into Kentucky). <u>Map</u>	7.0 Mi 10.8 Mi Total
185 EXIT	WEST	6. Merge onto I-275 W via EXIT 185 toward Airport. Map	2.1 Mi 12.9 Mi Total
2 EXIT ₽		7. Take the Mineola Pike exit, EXIT 2. <u>Map</u>	0.3 Mi 13.3 Mi Total
4	3076	8. Turn left onto KY-3076 / Mineola Pike. <u>Map</u> If you reach I-275 W you've gone about 0.2 miles too far	0.3 Mi 13.5 Mi Total
4		9. Turn left onto Olympic Blvd. <u>Map</u> If you reach Circleport Dr you've gone about 0.3 miles too far	0.4 Mi 14.0 Mi Total
41		10. Turn left onto Atlantic Ave . <u>Map</u> Atlantic Ave is 0.2 miles past Gap Way If you reach Turfway Rd you've gone about 0.5 miles too far	0.2 Mi 14.2 Mi Total

11. 37 ATLANTIC AVE is on the right. Map

37 Atlantic Ave, Erlanger, KY 41018-3151

Total Travel Estimate: 14.16 miles - about 21 minutes



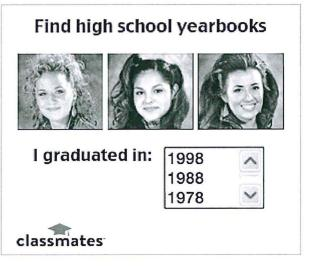
©2015 MapQuest, Inc. Use of directions and maps is subject to the MapQuest Terms of Use. We make no guarantee of the accuracy of their content, road conditions or route usability. You assume all risk of use. <u>View Terms of Use</u>



Trip to:

2280 Executive Dr

Lexington, KY 40505-4808 87.13 miles / 1 hour 24 minutes Notes



	Ą	200 Clay St, Dayton, KY 41074-1257	Download Free App
•		1. Start out going south on Clay St toward 3rd Ave. Map	0.2 Mi 0.2 Mi Total
•	8	2. Turn right onto 6th Ave / KY-8. Continue to follow KY-8. <u>Map</u> KY-8 is just past 5th Ave Angels In Training Child Care is on the corner If you reach 7th Ave you've gone a little too far	1.4 Mi 1.6 Mi Total
1\$	NORTH	3. Merge onto I-471 N via the ramp on the left toward Cincinnati (Crossing into Ohio). <u>Map</u> If you reach Linden Ave you've gone about 0.1 miles too far	0.7 Mi 2.4 Mi Total
	WEST) 4. Merge onto US-50 W / Fort Washington Way W via EXIT 6A toward I-71 S / I-75 / Third St. <u>Map</u>	1.4 Mi 3.8 Mi Total
21	SOUTH	5. Merge onto I-71 S toward Louisville / Lexington (Crossing into Kentucky). Map	19.5 Mi 23.3 Mi Tota
ኻ	солтн 75	6. Keep left to take I-75 S toward Lexington. Map	63.1 M i 86.4 Mi Tota
110 EXIT		7. Take the US-60 exit, EXIT 110, toward Lexington. Map	0.2 M i 86.6 Mi Tota
RAMP		8. Keep right to take the ramp toward Lexington. Map	0.03 Mi 86.6 Mi Tota
21	(WEST)	9. Merge onto Winchester Rd / US-60 W. <u>Map</u>	0.4 M i 87.0 Mi Tota
Þ		10. Take the 3rd right onto Executive Dr . <u>Map</u> Executive Dr is 0.1 miles past Thunderstick Dr If you reach Patchen Wilkes Dr you've gone about 0.7 miles too far	0.1 Mi 87.1 Mi Total

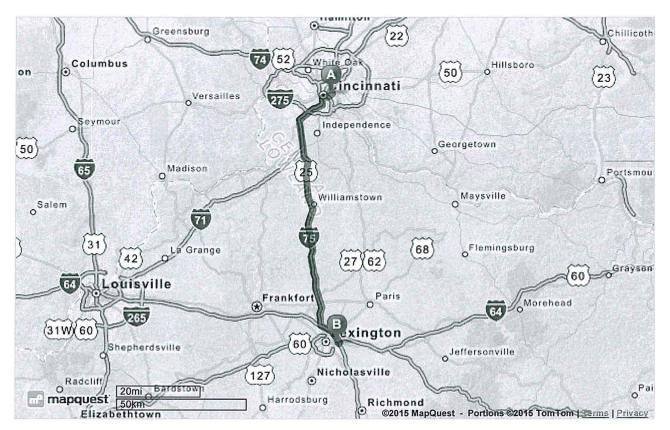


11. 2280 EXECUTIVE DR is on the right. Map

Your destination is just past Buena Vista Rd If you reach Thunderstick Dr you've gone about 0.1 miles too far

2280 Executive Dr, Lexington, KY 40505-4808

Total Travel Estimate: 87.13 miles - about 1 hour 24 minutes



©2015 MapQuest, Inc. Use of directions and maps is subject to the MapQuest Terms of Use. We make no guarantee of the accuracy of their content, road conditions or route usability. You assume all risk of use. <u>View Terms of Use</u>